# Division of Capital Program Support



### **Capital Program Support**

- Most diverse Division at NJDOT
- Combination of:
  - Practitioners, keepers of standards, and SMEs









**Utility Management** 

Program

Management

Office (PMO)

Design Standards Bureau of
Landscape
Architecture
and
Environmental
Solutions
(BLAES)



Utility Management

Program

Management

Office (PMO)

Design Standards Bureau of
Landscape
Architecture
and
Environmental
Solutions
(BLAES)



# UTILITY MANAGEMENT OFFICE

## What's Utility Management?

Integral process that enables project managers and project team members to make informed utility-related project decisions



# Why is Utility Management important?

Poor utility decisions can lead to:

- extended construction times
- safety concerns
- increase costs







### Who are the Stakeholders?

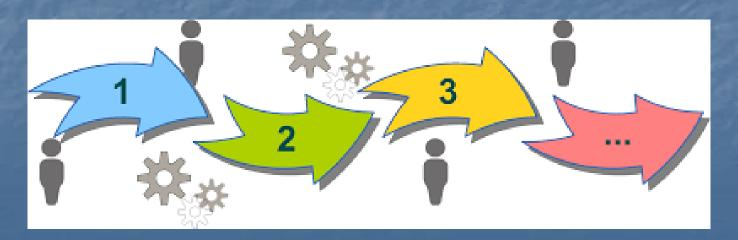
- Utility Management Office
- NJDOT Project Manager
- Designer
- Utility Company
- Resident Engineer





# Utility Management Process

- Identifying potential utility impact issues
- Coordinating proposed utility work
- Preparing utility agreements and modifications
- Preparing utility agreement plans





# Utility Management Process Tools

- Utility Contact Letter & Utility Base Plans
- Utility Risk Assessment Plan
- Utility agreements and modifications
- Utility agreement plans



## Utility Management Information

Website



highway right-of-way requires coordination among the Project Manager, designer and the utility owners. The Office of Utility Management

relocation of utility facilities when and if required during the design and

develops and maintains all the documents required to complete the

construction of the State's highway project.

Utility Management webpage

Templates

Glossary

**Best Practices** 

Subject Matter Experts



Utility Management

Program


Management

Office (PMO)

Design Standards Bureau of
Landscape
Architecture
and
Environmental
Solutions
(BLAES)


### Program Management Office (PMO)

- ☐ Center For Improvement (CFI)
- □ Contract Management
- ☐ Claims, Risk, and VE (CRAVE)
- ☐ Schedule & Budget Management
  - **PMRS**



## Center For Improvement

Coordinate



Facilitate



Implement



# **Center For Improvement**

Oversee NJDOT's Capital Project Delivery (CPD) process

Work on Process improvement projects



PM training

Coordinate with internal & external stakeholders

# Capital Project Delivery (CPD) process?

- NJDOT PM evaluate, plan, design & construct capital projects
- Process:
  - provides consistency
  - works to ensure a quality product
    - on time
    - at the lowest possible cost









### Capital Project Delivery (CPD) process



### New Jersey Department of Transportation Project Delivery Process



### **Problem Screening**

Planning Funds

Funding

Review Problem Statement
Subject Matter Expert Review
Check NJDOT Management Systems
Prioritize Problem Statements
Conduct Field Investigation
Validate Problem

Recommend Preliminary Project Scope

CPC Approval and Assignment

Public Involvement

Products

Key

Obtain MPO Approval and Public Input

Problem Statement Validation
Problem Screening Report
Charter
Proposed Project Assignment

Division of Capital Investment Strategies & Division of Project Management

### **Concept Development**

Planning Funds

Conduct Data Collection

Evaluate Deficiencies and Identify
Fatal Flaws

Evaluate Planning Alternatives Coordinate with Stakeholders

Complete Environmental Screening Assess Right of Way (ROW) and Access Impacts

Determine Preliminary Preferred Alternative (PPA)

Identify Substandard Design Elements

Determine Environmental Document
Prepare Construction Cost Estimate
Select Designer

Execute Public Involvement Action Plan

CTRL + Click to select

Design Communications Report
Concept Development Report:
Purpose and Need Statement
Preliminary Preferred Alternative
Environmental Document
Classification
Preliminary Engineering Scope
Statement

**Division of Project Management** 

### **Preliminary Engineering**

Preliminary Engineering Authorization

Coordinate with Stakeholders

Conduct Environmental Analysis for

Initiate Roadway Engineering

Initiate Structural Engineering

Initiate ROW and Access

**Initiate Utility Engineering** 

Prepare Final Design and Construction Cost Estimates

Manage Project Contracts

Execute Public Involvement Action Plan

Design Communications Report Preliminary Engineering Report:

Approved Environmental Document

Approved Design Exception Report

Cost Estimates (Final Design & Construction)

Approved Project Plan Final Design Scope Statement

Division of Project Management

### **Final Design**

Final Design Authorization ROW/Utility Authorizations

Manage Project Communications
Complete Roadway Engineering
Complete Structural Engineering
Complete ROW and Access

Complete Utility Engineering
Complete Environmental Process

Prepare Final Design Submission

Certify Construction Contract Documents

Manage Project Contracts

### Construction

Construction Authorization

Advertise for Bids

Award Project

Conduct Construction Startup

Conduct Mobilization

Manage Construction Changes

**Conduct Construction Operations** 

Complete Construction

Closeout Project

Execute Public Involvement Action Plan

Design Communications Report Environmental Reevaluations and Permits

Access Permits

Acquisition of ROW

Construction Contract Documents Supporting Agreements

**Division of Project Management** 

Keep Public Informed Maintain Community Support

**Design Communications Report** 

Completed Project

As-Builts

Closeout Documentation


Division of Project Management and Division of Construction Services and Materials or Operations

Released: 01/2016

## **Center For Improvement**

### Project Management (PM) Training

- Conducted for over 10 yrs.
- Held in Spring & Fall
- Sample courses:
  - PM Basics
  - PM Essentials
  - Contract Management & Negotiation Skills
  - Complex Project Management
  - Measuring Project Performance
  - Project Risk Management



### **Center For Improvement**

Coordinate with internal & external stakeholders

**NJDOT SMEs** 



FHWA



\* ACEC



\* STIC







Employee Intranet



Divisions & Bureaus

Forms

Admin. Directives

Mat. Announcements

Deleg of Authority

Policies & Standards

Training

Ethics Concerns

Useful Tools

Site Index

Helpful Links

Client Applications



All employees are welcome to participate. If you think you can capture in 10 words or less the essence of the work we do here at NJDOT and its importance to the taxpayers in our state, please feel free to submit your ideas.

> See the 3/9/17 NJDOT Connection for additional details



and Budget Center Manager Deadline: March 10th

FY 2018 Vendor Waiver Poll/Survey

Please respond to NJDOT Equipment, Materials & Supplies.



Treasury Cut-Off Deadline for Procurements for Fiscal Year 2017

Additional Information



Women's History Month Events:

### Celebration Friday, March 17th Time TBD Ewing MPR

The Women in Transportation Volunteer Subcommittee is sponsoring a day full of events to celebrate Women's History Month.

View Event Details

Panel Discussion: Connected Vehicles Friday, March 24th

12-1pm Ewing Training Room A



9am-4pm Foran Building



TRANS INF

Retirement Celebrations

NEWSLETTERS

**Quick Links** 

Select One

Select One

Select One

BUSINESS OBJECTS

Falcon/DMS

Administrative College

Charitable

Interior Signs

FAQS

References

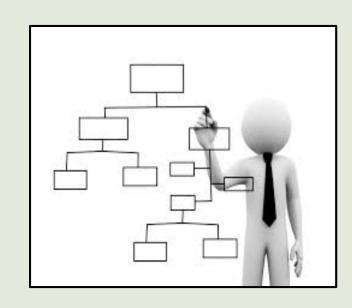


NJDOT Intranet

CPD Icon (under "References")

### Program Management Office (PMO)

- ☐ Center For Improvement (CFI)
- □ Contract Management
- ☐ Claims, Risk, and VE (CRAVE)
- ☐ Schedule & Budget Management
  - **PMRS**





### What we do!

- Provide CPM staff with tools necessary to effectively manage the Contract Management Lifecycle
- Assist with execution of NJDOT Procurement Process
- Administer contracts once a Consultant is selected
- Assist with close out Capital Projects upon completion



## **Contract Management Tools**

- Financial Management Information Systems (FMIS)
  - Department-wide
  - Used to input and monitor funding information
- Business Objects
  - Tool for accessing the Data Marts for reporting:
  - FMIS, PMIS, NJCFS, MACSe, Payroll, eCats and TransInfo.




# **Types of Consultant Solicitations**

- Single Project
- Term Agreement
- Multi-Project
- Group
- Batch





### Where to find information?




**Business Objects** 



### Program Management Office (PMO)

- ☐ Center For Improvement (CFI)
- □ Contract Management
- ☐ Claims, Risk, and VE (CRAVE)
- ☐ Schedule & Budget Management
  - **PMRS**



# CLAIMS

RISK ANALYSIS VALUE ENGINEERING



## What does the Claims team do?

- Manage the Contractual Claims Resolution Process
  - Process is used to resolve the dispute of the change/claims condition outside of litigation



# What is a change?

A change condition is a <u>believed difference</u> between the <u>contract requirements</u> and the <u>actual requirements</u> imposed during construction or if the site conditions differ from what was originally expected



### What is a claim?

When a Contractor believes there a change condition on a construction project that is in dispute with the Department



# What are the Process steps?

Step I – Review by the Resident Engineer

Step II – Review by the Dispute Review Board

Step III – Review by the Claims Committee

Step IV - Non Binding Mediation

### Claims Guidance

New Jersey
Department of Transportation



Standard Specifications for Road and Bridge Construction

2007

NJDOT Specification 107.12

### 107.12 THE CONTRACTUAL CLAIM RESOLUTION PROCESS

### 107.12.01 Satisfying the Notice Requirements

If the Contractor has provided the RE notice of change as specified in 104.03.04, the RE and the Contractor may negotiate a resolution, even if the full impact has not been determined. If a notice of change has not been resolved, the Contractor may initiate the contractual claims resolution process.

To initiate the contractual claims resolution process, submit to the RE a Contractual Notice Form for the claim. At a minimum, include the following information with the Contractual Notice Form:

- A detailed factual statement of the claim providing all necessary dates, locations, and Items affected by the claim.
- 2. The date on which facts arose that gave rise to the claim.
- A copy of notice given to the Department pursuant to any other Subsection of the Contract that relates to the matter giving rise to the claim.
- 4. The name, function, and activity of each individual involved in or knowledgeable about the claim.
- The specific provisions of the Contract that support the claim and a statement of the reasons why the provisions support the claim.
- 6. A detailed factual statement of the actions taken by the Contractor to mitigate the claim.
- 7. If the claim relates to a decision of the Department that the Contract leaves to the Department's discretion or as to which the Contract provides that the Department's decision is final, the Contractor shall set out in detail the facts supporting its contention that the decision of the Department was fraudulent, arbitrary, or capricious.
- The identification of documents and the substance of communications relating to such claim.
- If an extension of Contract Time is sought, the specific days sought and the basis for the claim, supported by
  the Contractor's approved baseline progress schedule and updates, as well as relevant fragnets. Include a time
  impact evaluation of the delay as specified in 108.11.01.C.
- If additional payment is sought, provide a breakdown of the amount sought in the manner specified in 104.03.08, or other calculations and basis of the amount sought.
- If additional payment is sought, the Contractor may provide the bid documents when escrowed with an escrow custody agent, as specified in 103.05.
- 12. The Contractor must state in writing that all documentation in support of the claim has been provided to the Department and that the Contractor has requested that the review process begin.

If the Department determines that the submitted Contractual Notice Form does not provide sufficient information, the Department will consider the Contractual Notice Form incomplete for the purpose of processing the claim under the Contractual Claim Resolution Process, and the Department will notify the Contractor of the missing components required to start the process. The Department will not initiate formal discussions or meetings concerning a claim submitted on an incomplete Contractual Notice Form.

The Department will review alleged liability and damages at the same time.

# Risk Management Process

 Process that enables project team members to make informed decisions on projectrelated risks

 Proactively manage project risks over the life of the project





### FIVE KEY COMPONENTS

- Risk Planning
- Risk Identification
- Risk Analysis
- Risk Response Planning
- Risk Monitoring and Control

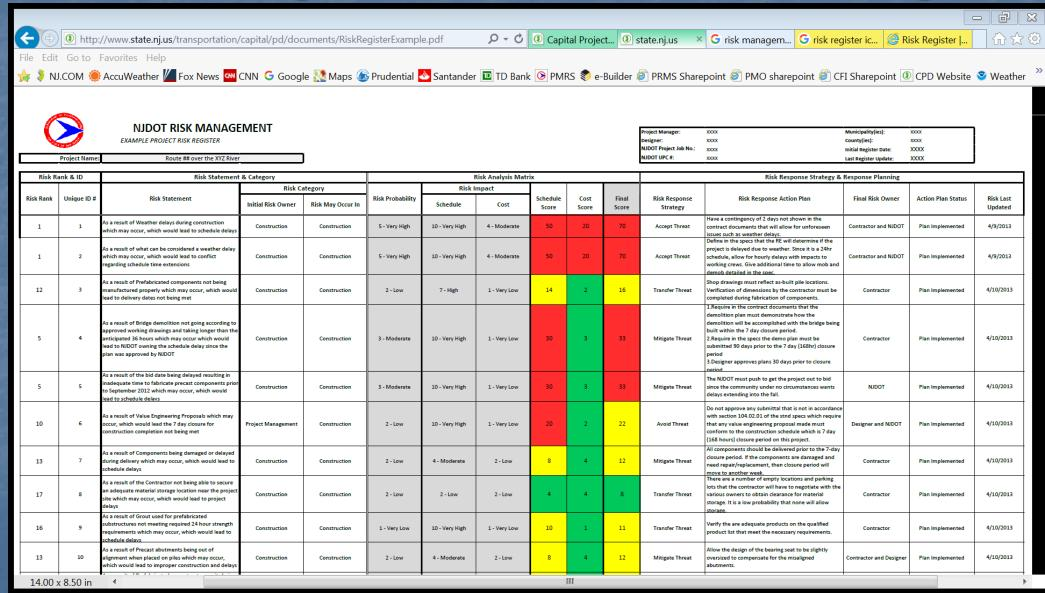


# Risk Management Tool – Risk Register

- Tool for Project Managers and Designers
- Documents project risks
- Addresses the project risks
- Utilized throughout the project life cycle



## Risk Management Tool – Risk Register



## Risk Management Guidance



project and documenting their characteristics.

magnitude of impact.

• Risk Analysis: Prioritizing risks for further analysis or action by

assessing and combining their probability of occurrence and

• Risk Response Planning: Developing options and actions to

Risk Management webpage

Scope Management

Utility Management

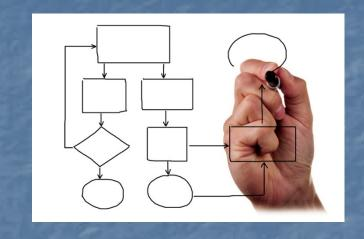
Oversight Agreement

Stewardship and

## **CPD**Website

### VALUE ENGINEERING

 Systematic process of review and analysis of a project during the Concept Development and design phases



**SHWA** mandate for projects over \$40 million on bridge projects and \$50 million on roadway projects on the National Highway System



## VALUE ENGINEERING WORKSHOP

 Attended by multidiscipline SME's <u>not</u> involved in the selection of a Project's Preliminary Preferred Alternative (PPA)

 Independent team can bring a fresh outside view of alternate solutions from other similar projects



### WORKSHOP GOALS

Brainstorm and evaluate recommendations that provide an "Equal Product" with an increased value that addresses safety, reliability, constructability, schedule and meets the "Purpose and Need" of the project



### VALUE ENGINEERING Guidance



**CPD**Website

Value Engineering webpage

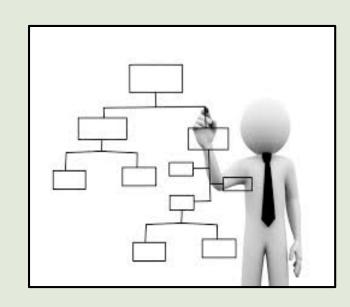
Utility Management

Value Engineering

Flow Charte

### Program Management Office (PMO)


- ☐ Center For Improvement (CFI)
- □ Contract Management
- ☐ Claims, Risk, and VE (CRAVE)
- ☐ Schedule & Budget Management
  - **PMRS**



### **Schedule Management**

**Schedule:** a collection of a project's activities and milestones with start and finish dates

- Activities in a schedule are determined from work efforts from a *Scope Statement* 



### **NJDOT Schedules - Primavera P6**

### **NJDOT uses Primavera P6**


- P6 uses the Critical Path Method (CPM)
- CPM developed by the US Navy in 1958



#### **Used world-wide:**

- Three Gorges Dam project in China
- Hoover Dam Bridge
- Pentagon reconstruction following 9/11
- Nuclear power plants, cable TV, US Military, NASA

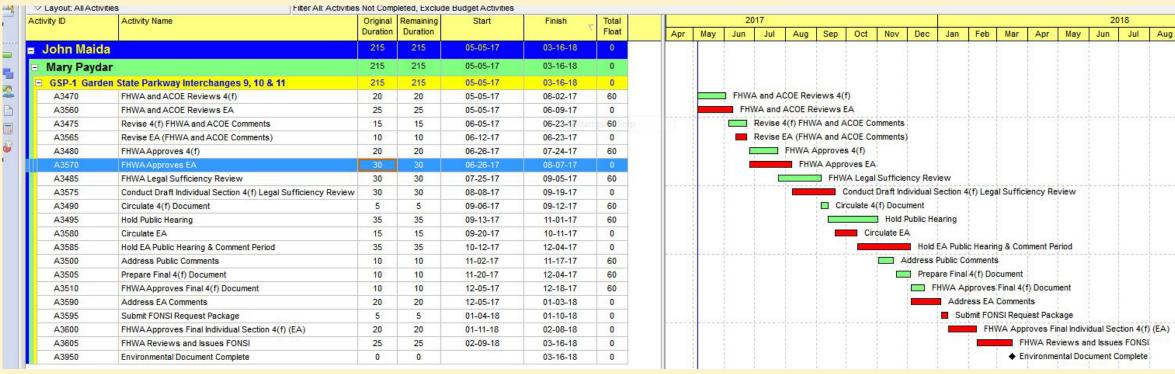
**First large-scale application:** construction of the *World Trade Center* in 1968





## Critical Path Method (CPM)

Critical path is typically represented by the red bars. If those activities are delayed, they will delay the *entire* project.



The activities that are non-critical (those with green bars) can slip without delaying the project. However, if they are delayed too much, they will become critical!

### The importance of Accurate Schedules

### From all of the schedule information, we publish a variety of reports:

- A monthly report is sent to the Assistant Commissioner and representatives of all In-house units, to discuss during their meetings
- The dates are compiled and sent to the MPO's and the FHWA
- In addition, we use these dates for various reports; a bi-annual report goes to the Commissioner and the Deputy Commissioner, and an annual report is made to the Governor

## It is imperative that your schedules reflect accurate and realistic dates!

### NJDOT Schedules

### **Currently:** Primavera P6

- All projects in DPM, TSM and Construction use Primavera
- 350 +/- schedules (250 activities/schedule)



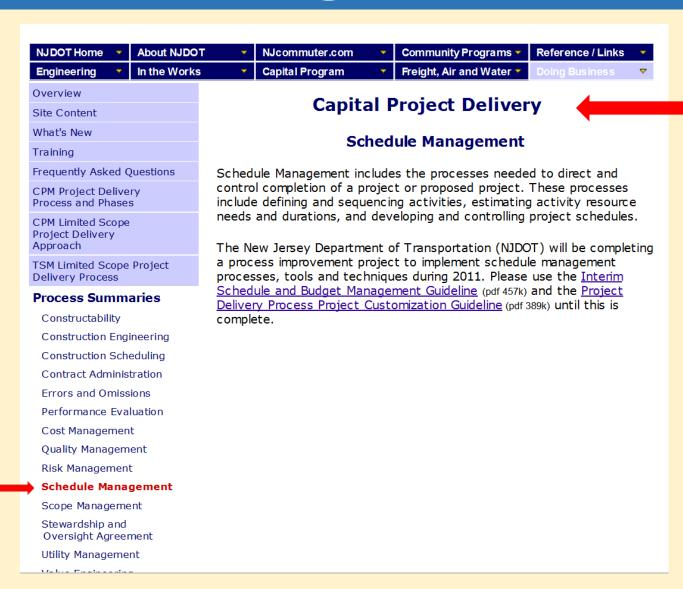
Soon: Primavera P6 to be replaced by e-builder



## Schedule Management Guidance

CPD

Website



Schedule Management webpage

## NJDOT Project Budget Process



### **NJDOT Project Budget Process**

Required to establish Federal funding

- No budget = No funding!
- Requirements?
  - Active schedule in Primavera
  - Accurate Scope Statement
- When?
  - Near the end of CD for PE
  - Near the end of PE for FD





### **NJDOT Project Budget Process**

### **Develop a Budget:**

- Associate activities with the appropriate SME units
- Circulate the budget to all in-house SME units
- SME units add hours
- Lock the budget and notify the PM
- PM will negotiate any man-hour changes w/SME units
- PM notifies us to finalize budget
- PM completes budget baseline form
- ERM signs budget baseline form



\* OSB can provide detailed reports to PM upon request

# Independent Cost Estimate (ICE)





## Independent Cost Estimate (ICE)

- Federally mandated for <u>all</u> consultant-designed projects
  - Prior to consultant selection
  - Codified under 23 CFR part 172
- Assist PM negotiation's with consultant designer
- Based on past history of similar job types
- Requirements?
  - Consultant's proposal without costs
  - Scope Statement





### Independent Cost Estimate (ICE)

### **Process:**


- Develop ICE based on job type & past history
- Provide recommended cost/man-hours to PM for review/concurrence
- Once negotiations are complete, the PM will provide us with the final negotiated cost/hours for records
- If the designer's proposal exceeds 10% of the ICE, the PM will review & may request further clarification

### Provide reports to PM if requested to aid in negotiations

- PM may request a Summary ICE report
  - provides a detailed comparison of design man-hour estimates between NJDOT's ICE values and the designer's proposal

### Program Management Office (PMO)

- ☐ Center For Improvement (CFI)
- □ Contract Management
- ☐ Claims, Risk, and VE (CRAVE)
- ☐ Schedule & Budget Management
  - **PMRS**





## What makes up PMRS program?

- e-Builder: Manage project documents, project reporting, cost, scope management, schedule information, automated routing, basic review and approvals
- ▶ Bluebeam: High level markup on plan sheets and assisting with SME reviews
- ▶ Digital Signature Application: Allow digital signature approval for contract documents and function as a legal replacement for raised seal/wet signature for Professional Engineers (probably DocuSign)

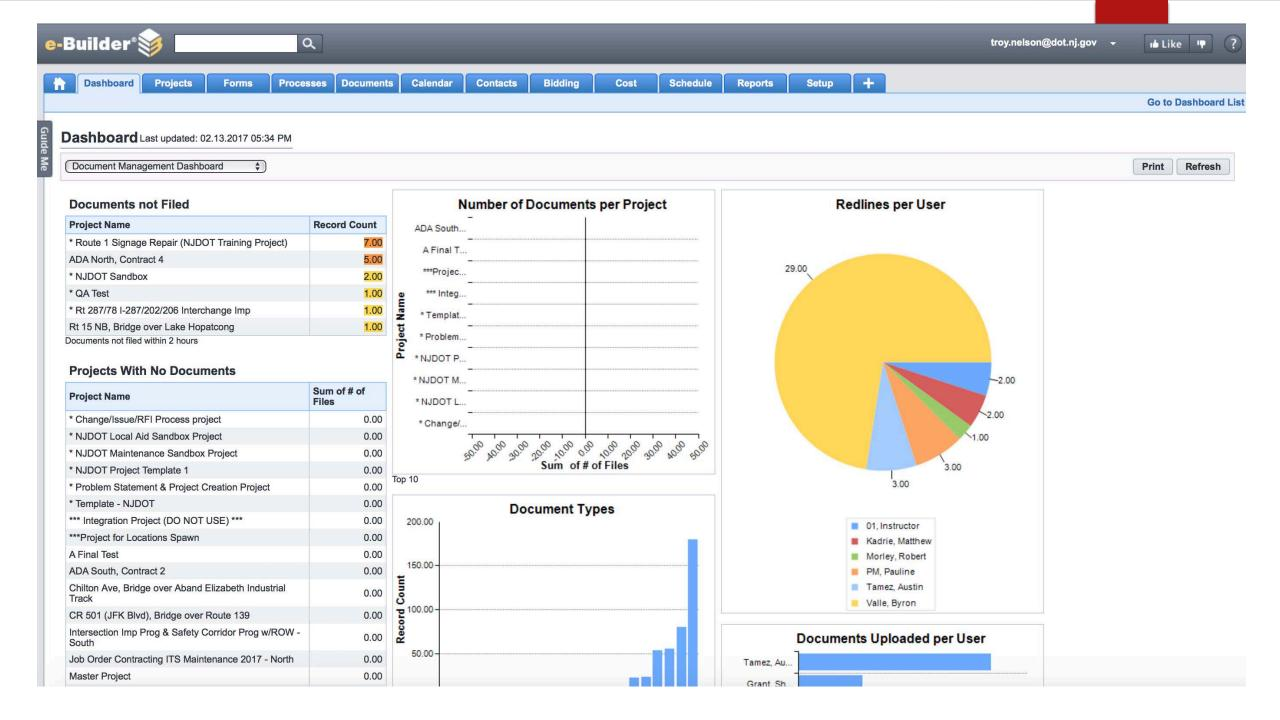




## Current High Level Schedule

- Initial Design (July to October 2016)
- Phase 1.1 Launch (November 2016)
- ▶ Phase 1.2
  - System Configuration (November 2016 to January 2017)
  - ► Integration/Custom Reporting (November 2016 to June 2017)
  - ► Training (June to August 2017)
  - ► Go-live (August 2017)
  - Adoption (August 2017 to September 2017)
- Complete Phase 1 Implementation (October 2017)





Q

Reports

Setup

+

**Hidden Projects** 





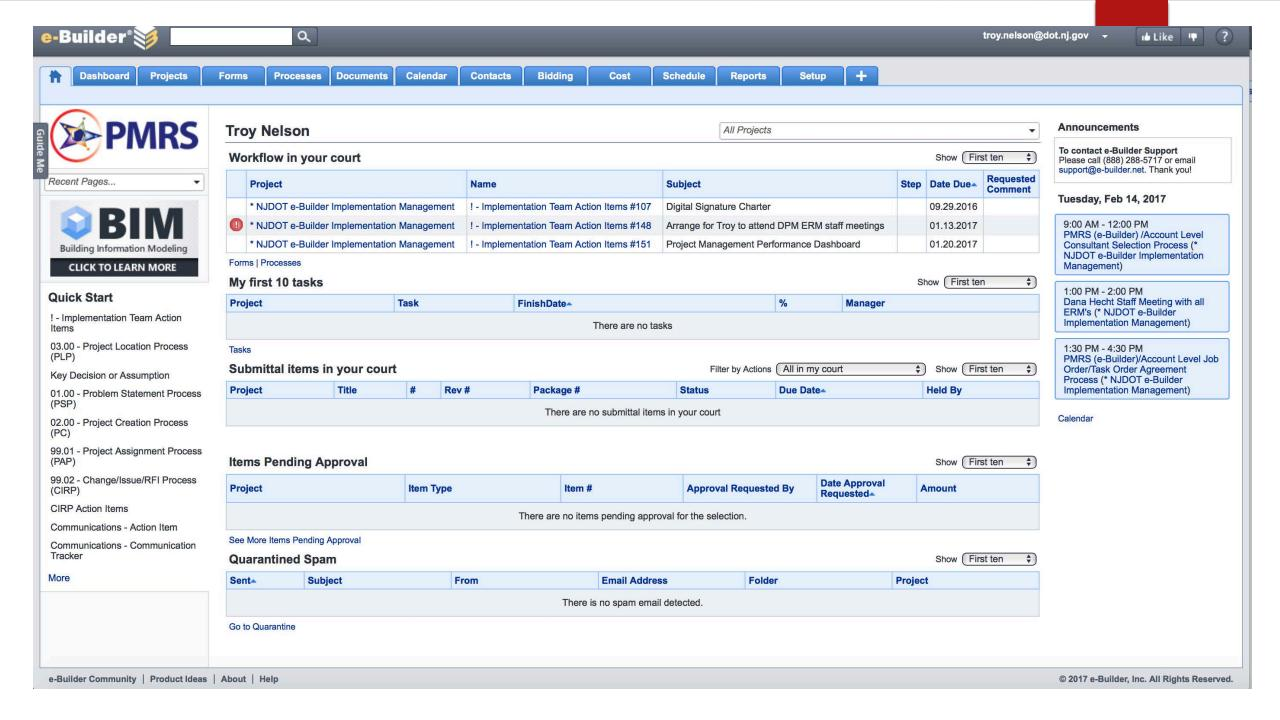
#### **Projects**

All Projects ♦ Edit | Add View

All Projects

Add Project


	Project ID -	Project Name	Program Manager	Project Manager	Assistant Project Manager	Designer
Edit		* NJDOT e-Builder Implementation Management				
Edit	0000000	* Problem Statement & Project Creation Project				
Edit	009231	Rt 46 Passaic Avenue to Willowbrook Mall	William Birch	Charles Henry	Sangaran Vijayakumar	
Edit	028042	Rt 1&9T/New Rd, St. Paul's Ave to Secaucus Rd	Laine Rankin	Jay Jeyamohan	Roland Bisda	Thomas Hicks
Edit	058006	Rt 22 Hilldale Place/North Broad Street	Atul Shah	Kamlesh Shah	Nilesh Patibandha	Ellen Kristiansen
Edit	083460	Rt 3 Bridge over Northern Secondary & Ramp A	Laine Rankin	Nirmin Nasef	Dhananjay Rana	Magdy Hagag
Edit	083710	Rt 40 Atlantic County Drainage	Thomas Saylor	John Campi	Wahida Yousoufzai	Nabil Hourani
Edit	093270	Rt 168 Bridge over Big Timber Creek	Thomas Saylor	Andrew Maevsky	Pooja Parmar	Steven Locke
Edit	103810	Rt 35 Heards Brook & Woodbridge Creek, Culvert Replace	William Birch	Omar Hameed	Hanaa Assad	James Buscek
Edit	113400	Rt 46, Rt 163 to Water St (CR 620)	Atul Shah	Nicole Einthoven	Meeta Patel	David Bizuga
Edit	113680	Rt 9 Jobs Creek Bridge	Thomas Saylor	Amy Kennard	Arpita Upadhyay	Kenneth Burkhardt
Edit	113790	Rt 71, Main Ave to Cedar Ave, Pavement	William Birch	Omar Hameed	Hanaa Assad	Alex Mankiw
Edit	114080	Rt 18, South of Texas Rd to Rues Lane, Pavement	William Birch	Samir Shah	Niranjan Patel	Steven Locke
Edit	1234567	* NJDOT Sandbox	Pauline PM	Paul PM		Donnie Designer
Edit	124250	Rt 33, Bentley Rd to Manalapan Brook	William Birch	Donald Locke	Bhagirath Dave	David Hutchinson
Edit	138010	Rt 55 SB Schooner Landing Rd to Sherman Ave	Thomas Saylor	John Zim	Bhupendra Shah	
Edit	143340	Rt 15 NB, Bridge over Lake Hopatcong	Atul Shah	Chris Manz	Bhavesh Shah	Michael Martynenko
Edit	143350	CR 501 (JFK Blvd), Bridge over Route 139	Laine Rankin	Alwin Eugene	Joshua Szulczewski	Steven Locke
Edit	144250	Rt 22, Bridge over NJT Raritan Valley Line	William Birch	Rashmin Patel	Piotr Kurcon	
Edit	153000	Rt 23, High Crest Dr to Macopin River	Atul Shah	Brian Mulcahy	Pankaj Shah	Bernard Boerchers
Edit	153160	Perkintown Rd (CR 644), Bridge over Rt 295	Thomas Saylor	Babulal Dhulesia	Nisharg Dalwadi	Chet Shah
Edit	153710	Rt 27, Dehart Place to Rt 21	Atul Shah	Kunalvir Kaushal	Chirag Patel	
Edit	153760	Rt 1, Rt 3 to 46th St	Laine Rankin	Mahesh Patel	Ashish Patel	
Edit	154000	Rt 9, Wrights Land to Harbor Rd	Thomas Saylor	Evans Marcellus	NamGiao Tran	
Edit	154140	ADA North, Contract 4	Atul Shah	Hardev Dave	Nilesh Bhavsar	Brian Mausert
Edit	154210	ADA South, Contract 2	Thomas Saylor	Andrew Maevsky	Pooja Parmar	Hong Sun
Edit	154250	Chilton Ave, Bridge over Aband Elizabeth Industrial Track	Atul Shah	Nicole Einthoven	Dinesh Shah	John Korunow





## Strategic Requirements

- ► Able to proactively manage CPM projects and project data
- ► Integrate (data sharing) with key Department management systems
- Electronic documents
- ► Automated work routing with multiple user review and comment
- Digital signature (including raised seal equivalent)
- Accessible
- Expandable





### What does this all mean?

- Enhance Collaboration and Approval
- ▶ Transparency
- \$avings
- ► Triggers and alerts
- ▶ Auditable Documentation
- ► Enhanced Project Execution







### Where to find information?

Search



Intranet
 Index
 NJDOT Internet
 NJHome
 Feedback







Utility Management

Program

Management

Office (PMO)

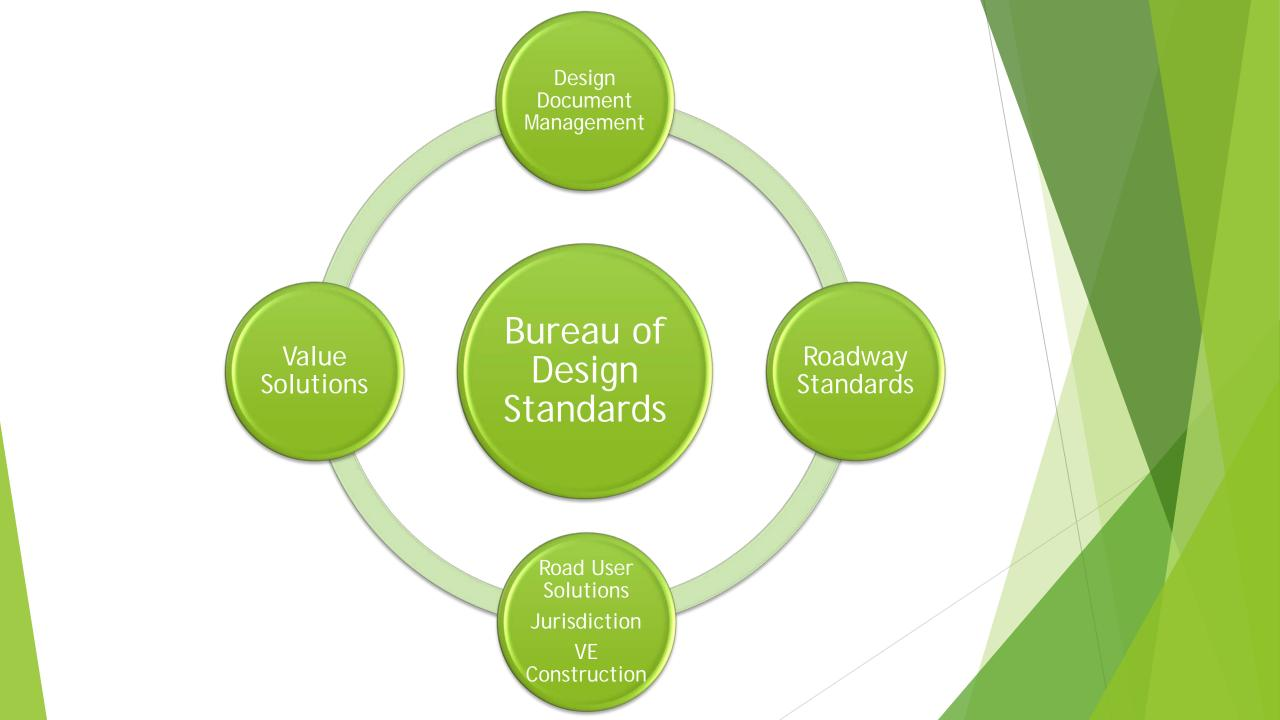
Design Standards Bureau of
Landscape
Architecture
and
Environmental
Solutions
(BLAES)

# Division of Capital Program Support

### Bureau of Design Standards

Director: Paul F. Schneider

**Executive Manager: Warren Howard** 




## Design Document Management Unit



## Design Document Management Unit


- Develops, maintains and publishes Baseline Engineering Documents such as:
  - > Standard Specifications for Road and Bridge Construction
  - Roadway Design Manual
  - > Bridge Design Manual
  - > Construction Details for Roadway-Traffic Control-Bridge
  - > Sample Plans







### **Announcements**

- ► BDC (Baseline Document Change)
- ► CAN (Corrective Action Notice)
- ► QIA (Quality Improvement Advisory)







### **Announcement Process and Procedure**

- ► Change requests forms are received from:
  - > Subject Matter Experts (SMEs)
  - > FHWA
  - > Deputy Attorney General's Office



Unit communicates with the requestors and assesses necessary changes



### **Announcement Process and Procedure**

- ► Sends out review requests Department wide
- Solicits comments
- Communicates with FHWA and receives approvals
- Prepares BDC announcements
- Receives signatures from the Director and the Assistant Commissioner
- ▶ Posts the Announcement on NJDOT website
- Responds to the queries received from users and provides clarification



## **Engineering Document Unit**

#### **Brief History and Purpose**

- Prior to July of 1996 Units kept their own records.
- ► To be <u>Efficient</u>, NJDOT combined all the information in one location.

#### Engineering Documents Unit (EDU) was FORMED!!!!

- Any projects from 1998 to present are currently in an electronic format.
- ► Any projects prior to that time frame are maintained on aperture cards with film backup.



#### Plan Request Process and Procedure

#### Who can send requests?

- ► In-house staff
- ► Contractors
- **▶** Consultants
- ► Land Surveyors
- Lawyers
- ► General Public

#### How are they received?

- ▶ E-mail
- Hand delivered by in-house personnel
- ► OPRA



#### How are they sent?

- ► E-mail
- Secured interface
- ► CD/DVD
- Hard copy



FDI		

#### New Jersey Department of Transportation

EDU Log Number

Engineering Documents Unit (EDU)
Phone: (609) 530-5587
FAX: (609) 530-6626
E-Mail: EDU\_Documents@dot.nj.gov

#### PLAN REQUEST FORM

Indicate the type of plans you are requesting	ig (Check all that apply)			
ROADWAY	BRIDGE/STRUCTURES**	BRIDGE/STRUCTURES**		
KEY MAP	GP&E			
TYPICAL SECTIONS	SIGN STRUCTURES			
CONSTRUCTION PLANS	PIERS			
DRAINAGE PLANS	ABUTMENTS			
PROFILES	BEARING PLAN			
TIE SHEETS	FRAMING			
GRADES	STEEL DETAIL	STEEL DETAIL		
LIGHTING PLANS	DECK CROSS SECTION			
ELECTRICAL	RETAINING WALL			
LANDSCAPE	NOISE WALLS			
SIGNING & STRIPING	OTHER (SPECIFY BELOW)			
OTHER (SPECIFY BELOW)	** CONTINGENT UPON SECURITY APPRO	VAL		
RIGHT OF WAY				
ENTIRE TRACT	NOTE: Traffic Signal documents and plans are r	NOTE: Traffic Signal documents and plans are not		
GENERAL PROPERTY	available in EDU.	available in EDU.		
JURISDICTION PLANS				
ROUTE:	SECTION:			
COUNTY:	MILEPOST(S):	MILEPOST(S):		
STRUCTURE NUMBER:**				
NJDOT JOB NUMBER:	NOTE: Required if it is an NJD	OT Projec		
O	THER INFORMATION			
Proj	TECTOR INTEGRALATION			
-	UESTOR INFORMATION			
COMPANY NAME:	PHONE #			

\*Fees will be charged UNLESS a NJDOT Job Number is provided.

REQUEST DATE:

# Plan Request Form

- Types of plans
  - Roadway
  - ► Right of Way
  - ► Bridge/Structures
  - ► Jurisdiction Plan

## **Processing of Working Drawings**

- ► Hard Copies of Working Drawings and Mylars of Construction Plans
  - > Are submitted to EDU by the PM
  - Drawings are forwarded to the appropriate person for approval/certification
  - After approval/certification, working drawings are distributed to resident engineer
  - > Plans are archived for future reference

## Receipt and Processing of Right of Way Plans

- Right of Way Plans are considered "living" documents
  - ROW are never As-Built
  - > Archived but remain Active
- Changes to the existing ROW
  - Sale / Purchase of Parcel / Easement, etc.
  - Changes are made by the ROW Engineering Unit
- New ROW purchased
  - > Submitted to EDU during or at completion of the project
  - > Plan sheets are numbered and entered in the ROW books
  - Placed in flat file drawers for future access





#### **EDU Additional Functions**

- Prepare, print and e-mail to the webmaster the weekly Cafeteria menu
- Scan/print color plan sheets
- > Scan large scale items to create electronic files
- Print & mount on foam core display boards
- ► Make CD/DVD copies in large quantities
- Laminate small and large scale items





# Roadway Standards

Vacant
Supervising Engineering 2
(609) 530-2499

Sowatta Eap
Project Engineer
(609) 530-2888

Diana Villanueva Senior Engineer (609) 530-6579


Hung Tang
Senior Engineer
(609) 530-5635


# Roadway Standards Unit Responsibilities

- Update the Department's design standards by:
  - > Researching information and standards adopted by other states, agencies, and organizations
  - > Consulting Subject Mater Experts (SME) for technical input
- Conducting reviews for CPM and other projects
- Performing field visits to determine and identify necessary ADA and guide rail involvements in projects


#### **Department Documents**

- Roadway Design Manual
- Standard Construction Details
- Standard Specifications
- Sample Plans







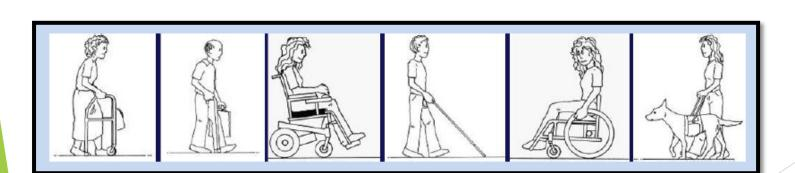


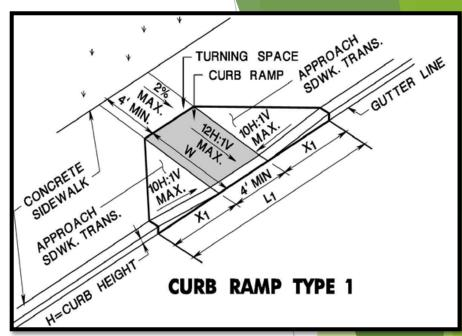
### **ADA Design**

Serve as the Americans with Disabilities Act (ADA) curb ramp Subject Matter Expert (SME)



Discuss innovative designs for curb ramps to make projects ADA compliant







### **Roadside Safety Features**

- ► <u>Guide Rail</u> Longitudinal barrier whose primary functions are to prevent penetration and to safely redirect a vehicle away from an obstruction.
- Concrete Barrier Curb Most common rigid median barrier in use today.
- <u>Crash Cushion</u> Protective devices that significantly reduce the severity of impacts with fixed objects.

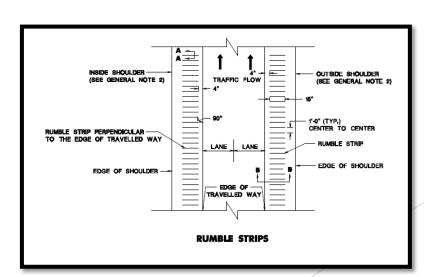




### **Rumble Strips**

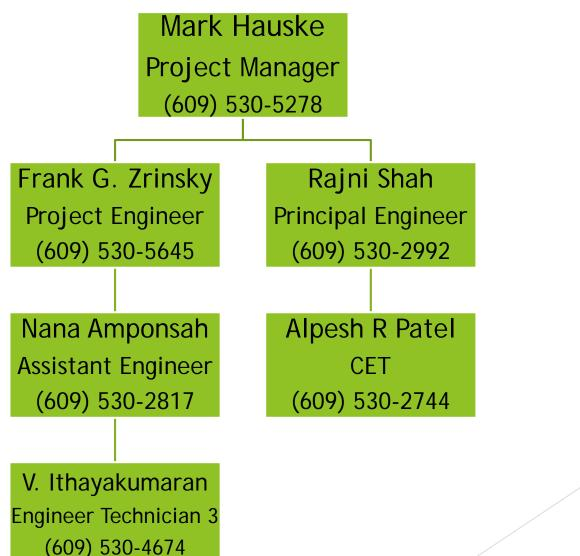
- Lead in the development of NJDOT centerline rumble strip standards
- Review shoulder and centerline rumble strip placement on projects








# Road User Solutions, Jurisdiction and Value Engineering Construction Units





#### **Road User Solutions Unit Functions**

- Evaluates construction staging
- Recommends appropriate project delivery methods
- Provides necessary information for the contract documents
- Reviews and recommends alternative construction staging
- Participates on the bi-annual Work Zone Safety & Mobility process review team
- Maintains and updates the NJDOT Road User Cost Manual





#### **Jurisdiction Unit Functions**

- Researches and responds to jurisdictional requests
- Reviews Jurisdictional Agreements and maps
- Provides technical assistance in developing Jurisdictional Agreements
- Responsible for scanning and cross-referencing executed Jurisdictional Agreements
- Maintains and updates the NJDOT Jurisdictional Manual for Highway Maintenance & Control

NEW JERSEY DEPARTMENT OF TRANSPORTATION

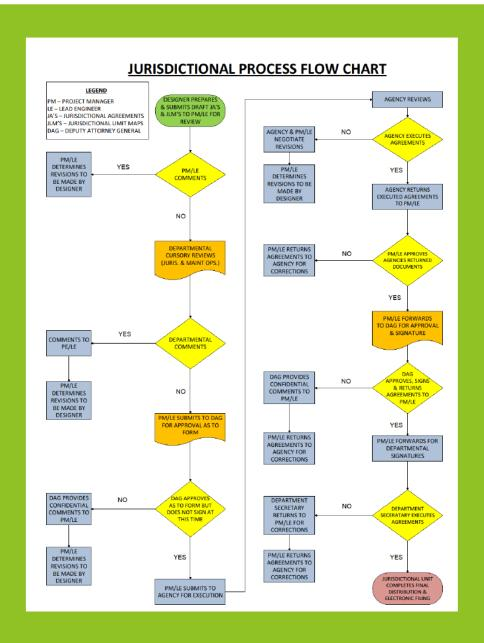
Jurisdictional Manual For Highway Maintenance & Control

Preparation and Execution of Jurisdictional Agreements and Limit Maps

OF TRANSPORTED

Prepared By The Jurisdictional Control Unit 2015





# Jurisdictional Manual for Highway Maintenance & Control

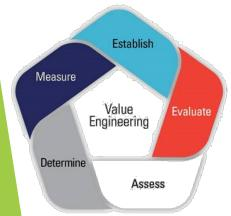
Preparation and Execution of Jurisdictional Agreements and Limit Maps

- Jurisdictional Process Flow Chart
  - Provides an overall view of the jurisdictional process



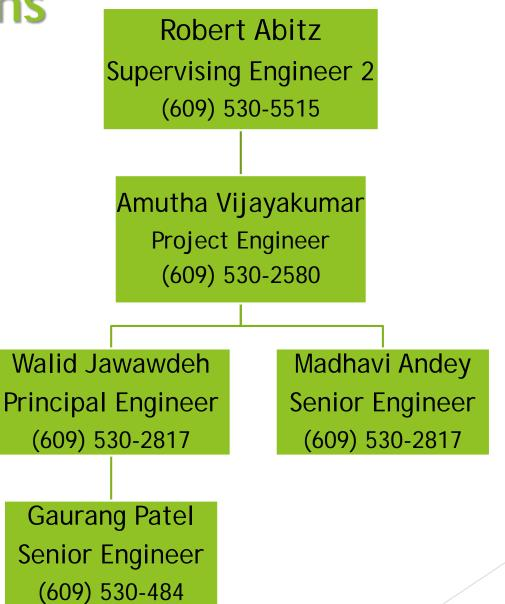
#### **VE Construction Unit Functions**

- Administers and facilitates the Department's Construction Value Engineering Program
- ► Evaluates all Value Engineering change proposals
- Prepares Construction Value Engineering summary of annual reports for the FHWA
- Maintains cumulative reports of proposals and measurable savings





#### Value Solutions



#### Value Solutions Involved in...

#### Highway Geometric Standards

(Radii, Sight Distance, Lane Configuration, Profiles, etc.)

- Geometrics are Related to Traffic Operations
  - Crashes
  - ► Level of Service at:
    - ► Interchanges
    - ► At-Grade Intersections
    - ▶ Driveways

#### Value Solutions Goals:

To get the most out of <u>Every</u> highway project.... for as little \$\$\$ as possible.

Although "Value" is the underlying goal....

"Balance" is the key word.



Achieving the Most Value requires finding the appropriate Balance....

Not overdesigning and Not the Cheapest.

In our world...

Balance means finding the appropriate Geometric Improvement that Achieves:

The Needed Safety Improvement,

The Needed Traffic Operations Improvement, and/or

The Needed Infrastructure Investment

On the other hand....

The Improvement must last for more than a few years....

Get In; Get Out; Stay Out .... BALANCE

VS the COSTS & IMPACTS

## The Project Delivery Process

- All Capital Projects & Local Aid Projects;
  - Concept Development (CD)
    - Developing the Footprint of the project (Alternatives Analysis)
    - Constructability
    - Reasonable Assurance (Concept Development)
  - Preliminary Engineering (PE)
    - On -Board Geometric Reviews
    - Design Exception Report
  - Final Design
    - Plan review
  - Construction
    - Change of Plans
- Major Access (Developers)

#### **Important Links**

- http://www.state.nj.us/transportation/eng/
- http://www.state.nj.us/transportation/eng/#Specifications
  - http://www.state.nj.us/transportation/eng/specs/2007/Division.shtml
  - http://www.state.nj.us/transportation/eng/specs/index.shtml#StandardInputs
- http://www.state.nj.us/transportation/eng/#Manuals
  - http://www.state.nj.us/transportation/eng/documents/pdf/jurisdiction.pdf
  - http://www.state.nj.us/transportation/eng/documents/RUCM/
  - http://www.state.nj.us/transportation/eng/documents/BSDM/
  - http://www.state.nj.us/transportation/eng/pdf/SamplePlans.pdf
  - http://www.state.nj.us/transportation/eng/documents/RDM/
  - http://www.state.nj.us/transportation/eng/CADD/v8/
- ► <a href="http://www.state.nj.us/transportation/eng/#Announcements">http://www.state.nj.us/transportation/eng/#Announcements</a>
  - http://www.state.nj.us/transportation/eng/documents/BDC/





Utility Management

Program

Management

Office (PMO)

Design Standards Bureau of
Landscape
Architecture
and
Environmental
Solutions
(BLAES)



Bureau of
Landscape
Architecture &
Environmental
Solutions (BLAES)

Executive Manager, Joseph Sweger



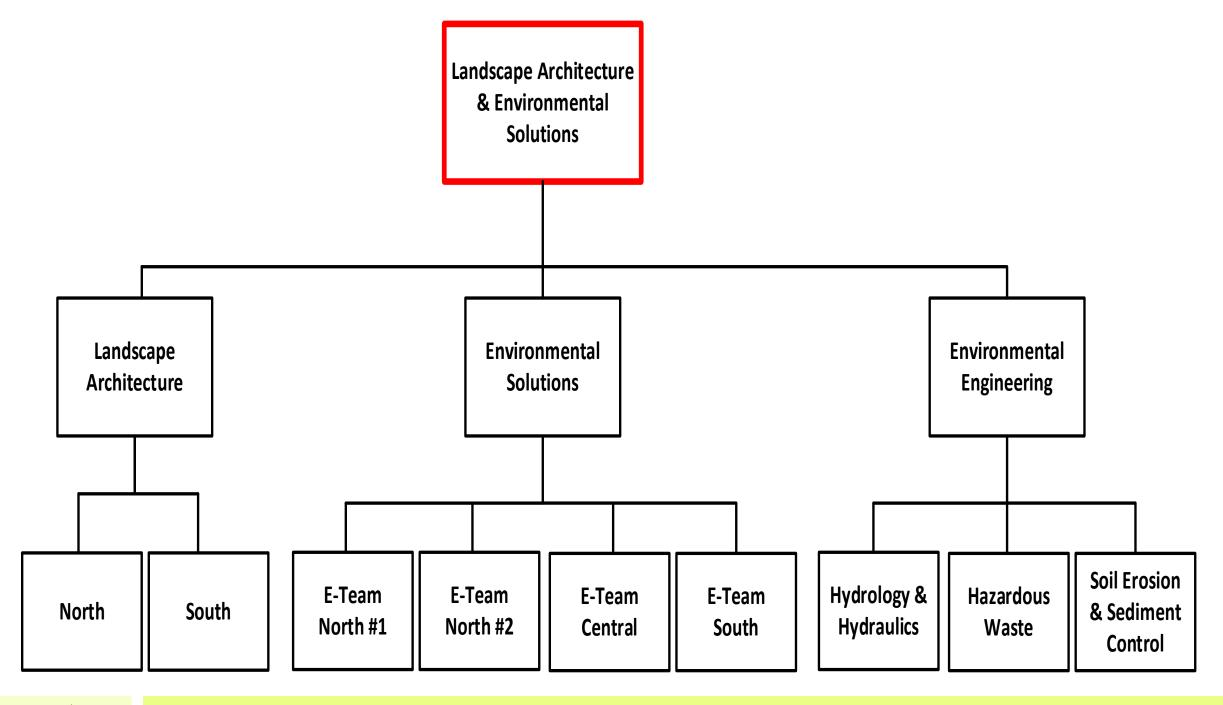


# Functions of the Bureau of Landscape Architecture & Environmental Solutions

- Providing project-related environmental services to Program
   Management to ensure that the Department is in compliance with all
   State and federal environmental regulations for all Capital
   construction projects
- Monitoring construction projects for compliance with all commitments resulting from regulatory agency requirements and from consultation with cultural resource agencies
- Providing landscape architectural services during design and construction, and coordinating aesthetics for Capital projects

# Functions of the Bureau of Landscape Architecture & Environmental Solutions (cont.)

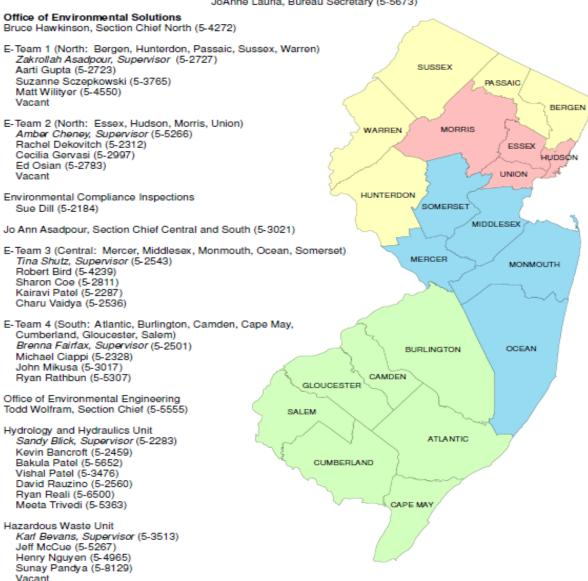
- Providing drainage-related engineering review and design for Access Permits, flooding studies, DEP-Land Use Regulation permits for bridge and highway projects, hydrology & hydraulic design of bridges and culverts, Storm Water Management facilities, and dams
- Reviewing and certifying to the local Soil Conservation District that the Department's projects comply with soil erosion control mandates; preparing RFAs (Request for Authorizations) for DEP approval under NJPDES program
- Preparing hazardous waste screenings, clearances, and remediation work plans for ROW parcels, and providing construction support.
- Administering all aspects of NJDOT's asbestos surveying & remediation concerns



## Offices of **Environmental** Solutions and **Environmental Engineering Program Areas**

Division of Capital Program Support Bureau of Landscape Architecture and Environmental Solutions Paul Schneider, Division Director (5-5367) Joseph Sweger, Bureau Manager (5-2985) JoAnne Lauria, Bureau Secretary (5-5673)





Vacant

Soil Erosion and Sediment Control Unit PLEASE NOTE: The Office of Landscape Architecture. Jay Khetani, Supervisor (5-2477) which is part of BLAES, has a separate jurisdictional map Updated January '17

# Office of Landscape Architecture

#### Bureau of Landscape Architecture & Environmental Solutions Office of Landscape Architecture

Joe Sweger, Manager

5-2985 JoAnne Lauria,Sec 2

5-5673

REGION

NORTH

BERGEN

HUDSON

#### Region North:

Paul Pospiech, Section Chief 5-5340 cell (609)203-5543

#### Design:

Nori Shepperd, Landscape Designer 1 5-3862

Phil Cyr, Landscape Designer 1 5-5659

Lana Davis, Landscape Designer 2 5-5675

Jon Lahoda, Landscape Designer 3 5-3736

#### Construction Support & Environ, Compliance:

Dan Miskowsky, Jr., C&M Tech 2 (609)273-5632

Eric Chestnut, C&M Tech 4 (609)306-1963

Brian Shankle, Landscape Designer 2 5-5452 cell (609)306-9230

GLOUCESTER CAMDEN
SALEM
ATLANTIC
CUMBERLAND

SUSSEX

WARREN

HUNTERDON

MORRIS

SOMERSET

PASSAIC

ESSEX

моммоитн

OCEAN

UNION

MIDDLESE

Statewide Programs:

R E G I O N S O U T H

Scenic Cindy Bloom-Cronin

Byways: 5-5676

Good Paul Pospiech Neighbor: 5-5340

No Net Loss Brenda Hammer Reforestation 5-5672

orestation >-Act:

> GEMZ: George Caruso 5-3702

SESC Paul Pospiech Vegetative 5-5340 Standards:

#### 5-5672 Design:

Region South:

Cindy Bloom-Cronin, Project Engineer Landscape 5-5676

Rich Attenello, Landscape Designer 1 5-5254

Lois Johann, Landscape Designer 1 5-5537

Brenda Hammer, Section Chief

Corey Wilson, Landscape Designer 3

#### Construction Support & Environ, Compliance:

George Caruso, Proj. Eng. Landscape 5-3702 cell (609)203-5542 John Garzio, C&M Tech 1 (609)306-9338 Felicia Dipietro, Landscape Designer 3 5-5573 cell (609)203-5536

#### Office of Environmental Solutions E-Teams' Responsibilities

- NEPA documents (EIS, EA, CED, Executive Order 215) for all Capital projects
- Section 4(f) documents
- Section 106 (cultural resources) consultation with State Historic Preservation Office
- Prepares applications for and obtains environmental permits
- Green Acres coordination
- Design plan phase reviews
- Environmental Reevaluations
- Wetland and riparian mitigation plans
- Construction monitoring for compliance with environmental permit and cultural resource commitments
- Track new and changing environmental rules, regulations, and laws; recommending policies and policy changes; developing programmatic environmental solutions

#### National Environmental Policy Act of 1969 (NEPA)

Agencies undertaking transportation activities with federal funding are required to:

- Comply with all applicable environmental requirements, including NEPA and Section 4(f)
- Prepare documentation of compliance to a level appropriate to the undertaking's potential to cause significant harm to the environment
- Evaluate alternatives (including a no action or no-build alternative) and make decisions that balance the need for the project with the social, economic and environmental impacts of the project
- Inform governmental entities & the public and provide them an opportunity to be involved in decision-making; and
- Implement measures to avoid, minimize or mitigate environmental impacts.

## National Environmental Policy Act

- - Uniform Relocation Assistance and Real Property Acquisition Policies Act of 1970
  - Section 4(f) of USDOT Act (49 USC 303)
  - Clean Air Act
  - Safe Water Drinking Act
  - Farmland Protection Policy Act
  - Solid Waste Disposal Act
  - Resource Conservation and Recovery Act of 1976 (RCRA)
  - Title VI of Civil Rights Act of 1964
  - Americans with Disabilities Act
  - Executive Order 12898 (Environmental Justice)

- Comprehensive Environmental Response, Compensation and Liability Act (CERCLA)
- Emergency Planning and Community Right to Know Act of 1986
- National Historic Preservation Act
- Economic, Social and Environmental Effects of Highways and Transit
- Highway Noise Standards
- Public Hearing Requirements
- Archaeological and Historic Preservation Act
- Archaeological Resources Protection
   Act
- AND MORE...

#### Federal Environmental Coordination & Approvals

- Federal Highway Administration
- U.S. Environmental Protection Agency
- U.S. Fish & Wildlife Service
- U.S. Coast Guard
- U.S. Army Corps of Engineers













#### State Environmental Approvals

- New Jersey Department of Environmental Protection (NJDEP)
  - SHPO
  - DLUR
  - Green Acres
- Meadowlands Commission
- Highlands Commission
- Pinelands Commission
- Delaware & Raritan Canal Commission





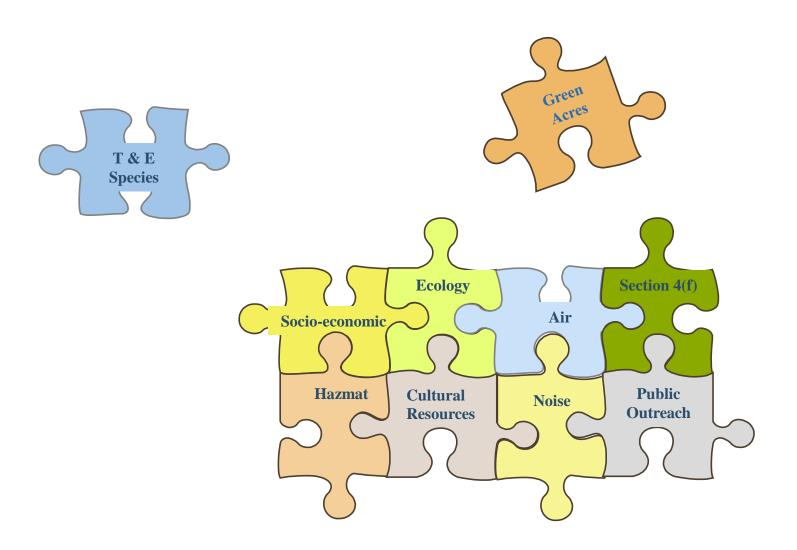








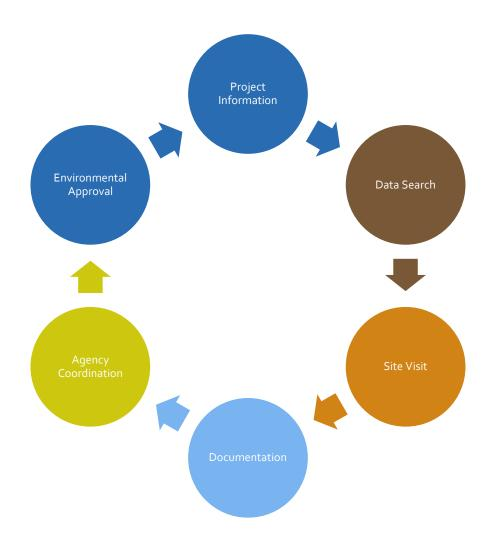
## **Environmental Disciplines**





#### **Environmental Delivery Process**

- Environmental Screening
- NEPA Approval
  - EO 215 (Approval or Exemption)
- Environmental Reevaluation



#### Information

- Project Purpose & Need
- Project Description
- Alternatives Analysis
- Public Outreach
- Agency Coordination



#### **Levels of Action**



Section 771.115 of 23 CFR defined the three classes of actions that determine how compliance with NEPA is carried out and documented for transportation projects:

- <u>Class I Environmental Impact Statement (EIS)</u> is prepared for projects that will cause a significant adverse effect on the environment.
- <u>Class II Categorical Exclusion (CE)</u> is prepared for projects that cause minimal social, economic or environmental impact.
- <u>Class III Environmental Assessment (EA)</u> is prepared for larger scale projects that do not meet the requirements for a CE or those for which the significance of the environmental impact is not clearly established.

# FHWA/NJDOT Programmatic Agreement for Processing Categorical Exclusions

Enables NJDOT to "Self-Certify" Certain projects (30 different CE types):

- Highway safety or traffic operations projects
- Highway resurfacing, restoration, rehabilitation, reconstruction
- Bridge rehabilitation, reconstruction, replacement
- Drainage work
- New signals and sign structures

#### **Capital Project Delivery Process**

### Concept Development

Purpose and Need Statement

Data Collection /Environmental Screening

Public Outreach

Selection of PPA

NEPA Classification

#### Preliminary Engineering

Technical Environmental Studies

Agency Coordination

Environmental Documentation

Approved Environmental Document

# Final Design/ROW

Continued Agency
Coordination

ROW Environmental Reevaluation

**Permits** 

Environmental Commitments and Mitigation

Construction ER

#### Construction

Environmental Commitments




# AVOID MINIMIZE MITIGATE

**ENVIRONMENTAL IMPACTS** 



#### Questions?









# Office of Landscape Architecture

Landscape Architecture is the art, planning, design, management, preservation and rehabilitation of the land for aesthetic and functional reasons.



# Office of Landscape Architecture

Provides Landscape Architectural services and coordinates aesthetics for NJDOT during the Project Delivery Process for all Capital Program transportation projects through the preparation of contract documents and construction support.

#### 買

# The Office of Landscape Architecture administers the following Programs

- No Net Loss Reforestation (NNL)
- Good Neighbor
- Scenic Byways
- Vegetative Canopy Management (VCM)
- Blue Star Memorial Highway




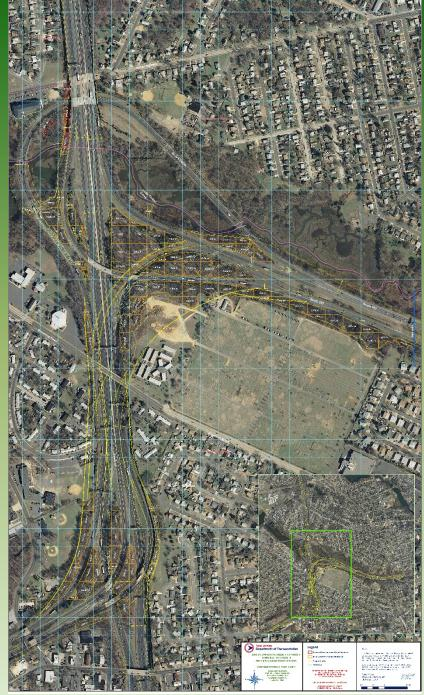
N.J.S.A. C13:1L-14.2 Chapter 10

- •Reforestation application required when at least ½ acre is deforested
- •Public Information Center is held for any deforestation over 1 acre
- Planting done on-site
- Planting done off-site
- •Monetary compensation if unable to fulfill replanting amount

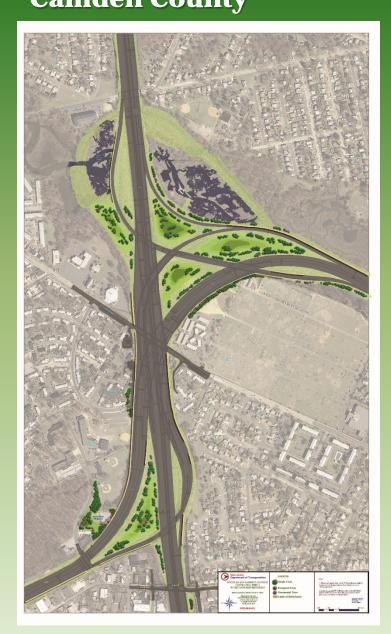
# Route 295/42/I-76 Direct Connect Camden County

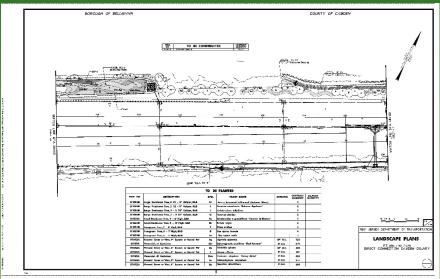






Route 295/42/I-76 Direct Connect Camden County













# Good Neighbor Planting Program

- Point Pleasant
- 9/11 Fields of Gold, Point Pleasant
- Deep Water Rest Area





### Good Neighbor Planting Program

- Route 80 State Police Memorial
- Route 130 Levitt Parkway
- New Jersey Department of Transportation







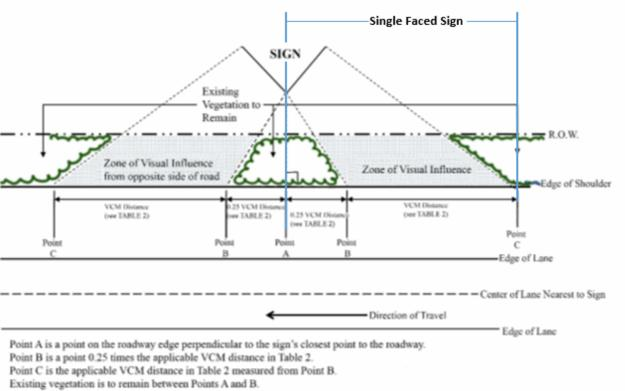


http://www.state.nj.us/transportation/community/scenic/byways.shtm

### Vegetative Canopy Management VCM

N.J.S.A. 27:1A-5 and 27: 1A-6

VCM Zones of Visual Influence: Double-Faced or Single-Faced Sign



#### **Blue Star Memorial**

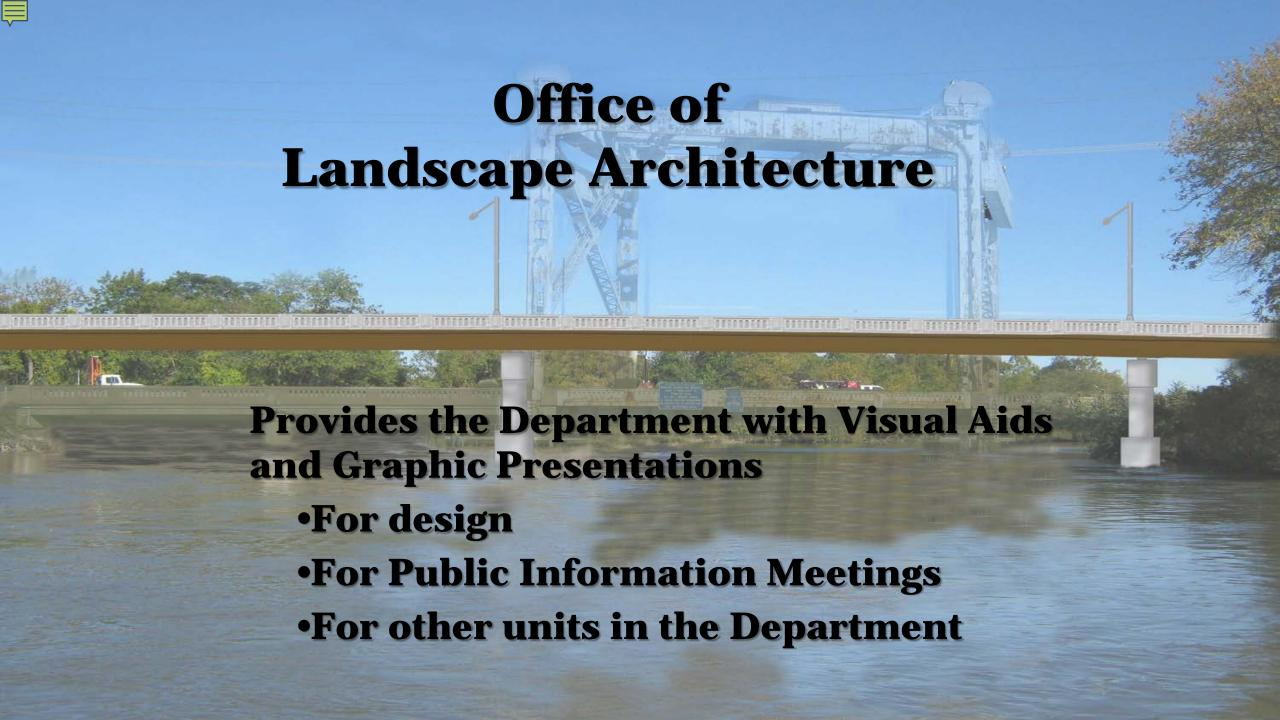
A Living Tribute to the Men and Women of New Jersey who serve in the armed forces














#### Public Information Center for Route 130 Raccoon Creek Bridge Replacement



NOTE:
ALL IMAGES ARE FOR REPRESENTATIONAL PURPOSES ONLY.












#### **Pre-Construction Public Information Center Route 31 CSX**



# Public forum presentation showing deforestation and proposed planting plan Route 206 over CSX Railroad



#### Route 280/ Route 21 Interchange Improvements Design Coordination Meeting – Public Outreach

Route 280/Route 21 Interchange Improvements



Office of Landscape Architecture Final Streetscape Design











Route 280/Route 21 Interchange Improvements



Office of Landscape Architecture Final Streetscape Design



Corner of Great Street



Concrete Compass Rose








Bridge Aesthetics

**Shark River Bridge** 











#### Retaining Walls Noise Barriers

**Route 18, New Brunswick** 

Route 1 & 9 / Route 35, Woodbridge






#### **Aesthetic Treatments**

**Route 36 Highlands Bridge** 







# Subject Matter Experts – Soil Erosion and Sediment Control





**Vegetative Standards** 







#### **Construction Support**

- Plant Inspection
- Plant Layout
- Installation
- Mock-Up Approval




























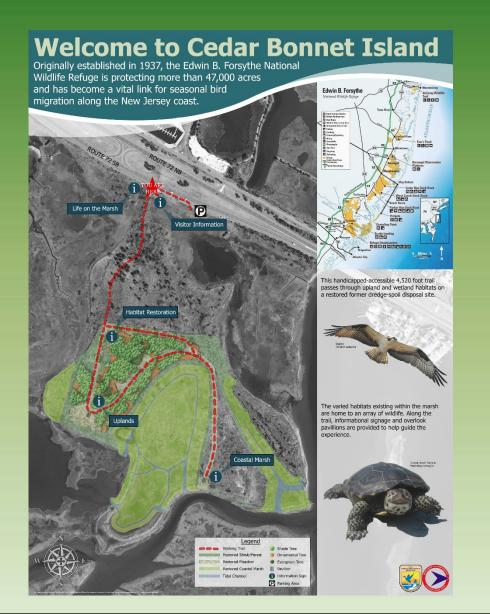








# Community Enhancements to Mitigate Construction Projects



#### Coastal Marsh



#### Pollinators








# Pocket Parks on excess parcels

**Route 30/ Route 9, Absecon** 







#### Raymond A. Brown Park

**Route 21, Newark** 









# Office of Landscape Architecture

- Main office contact
  - (609)530-5670
- Paul Pospiech, Section Chief Region North
  - Paul.Pospiech@dot.nj.gov
  - (609)530-5340
- Brenda Hammer, Section Chief Region South
  - Brenda.Hammer@dot.nj.gov
  - (609)530-5672



# Hydrology & Hydraulics

► Hydrology - the branch of science concerned with the properties of the earth's water, especially its movement in relation to land.



Hydraulics - the branch of science and technology concerned with the conveyance of liquids through pipes and channels, especially as a source of mechanical force or control





#### Why worry about runoff?

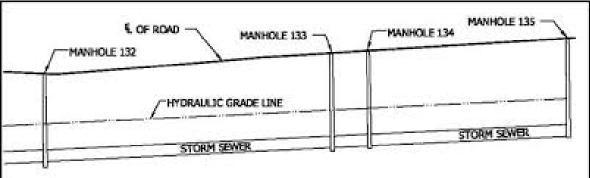
- N.J.A.C. 7:13 Flood Hazard Area Control Act (FHACA)
- N.J.A.C. 7:8 Stormwater Management





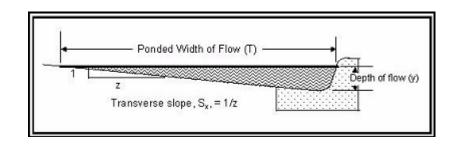
### **Drainage Review**

- ► Pipe Inverts
- Pipe sizing/capacity
- ► Hydraulic Grade Line (HGL)





### **Drainage Review Cont.**



► Gutter Spread

► Inlet Efficiency

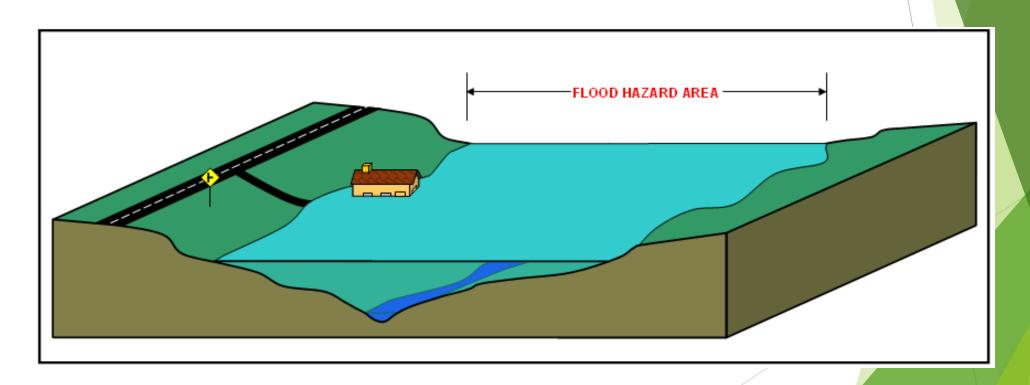
Table 10-7 Limits of Spread

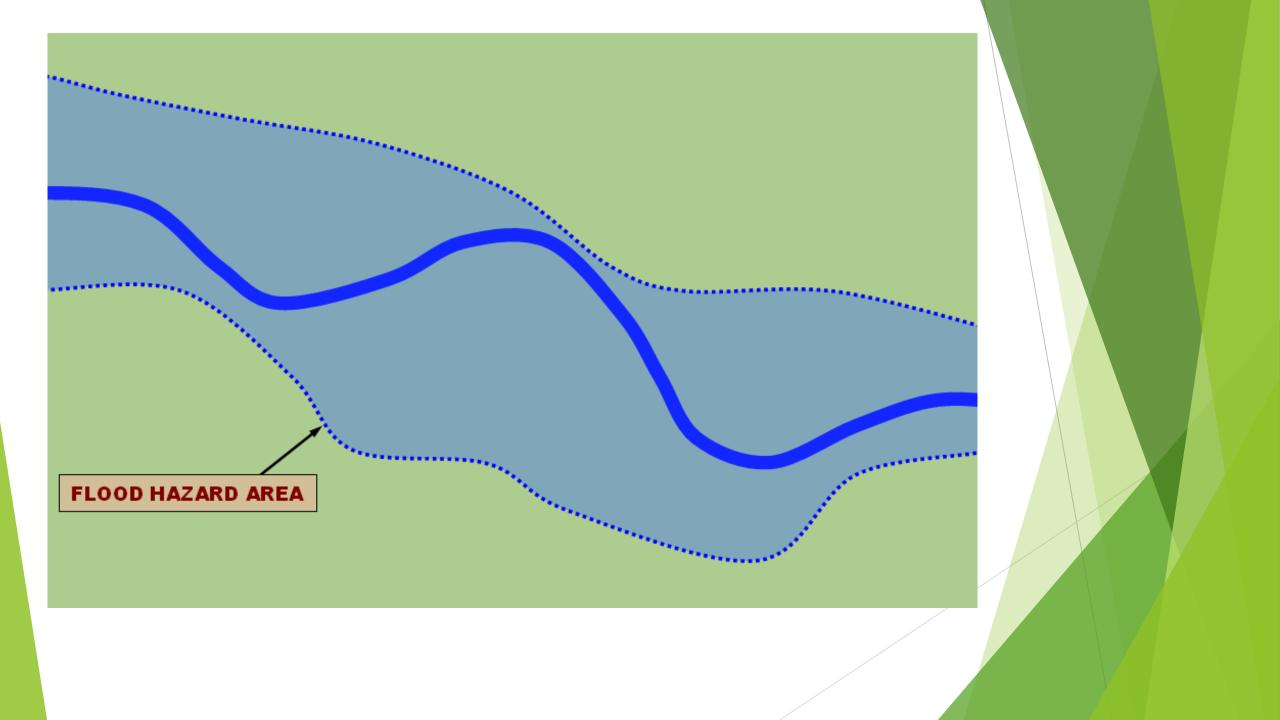
Lane Configuration	Interstate and Freeways	Land Service Roads
Live Lanes next to	Full Shoulder	1/3 Width of Lane
Shoulder		
(inside & outside)		
Live Lanes next to Curb		1/3 Width of Lane
Ramp Proper	1/3 Width of Ramp	1/3 Width of Ramp
Accel/Decel Lanes	1/2 Width of Lane	1/2 Width of Lane



#### Flood Hazard Area

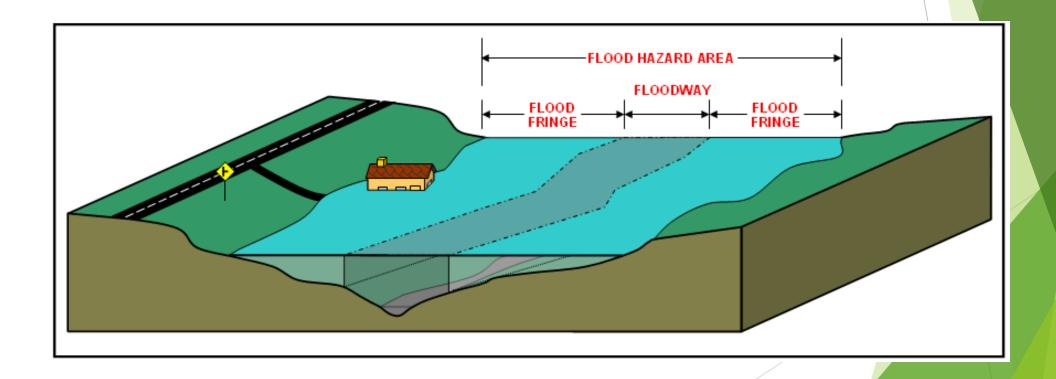
Approximately 35% of New Jersey lies in a flood hazard area

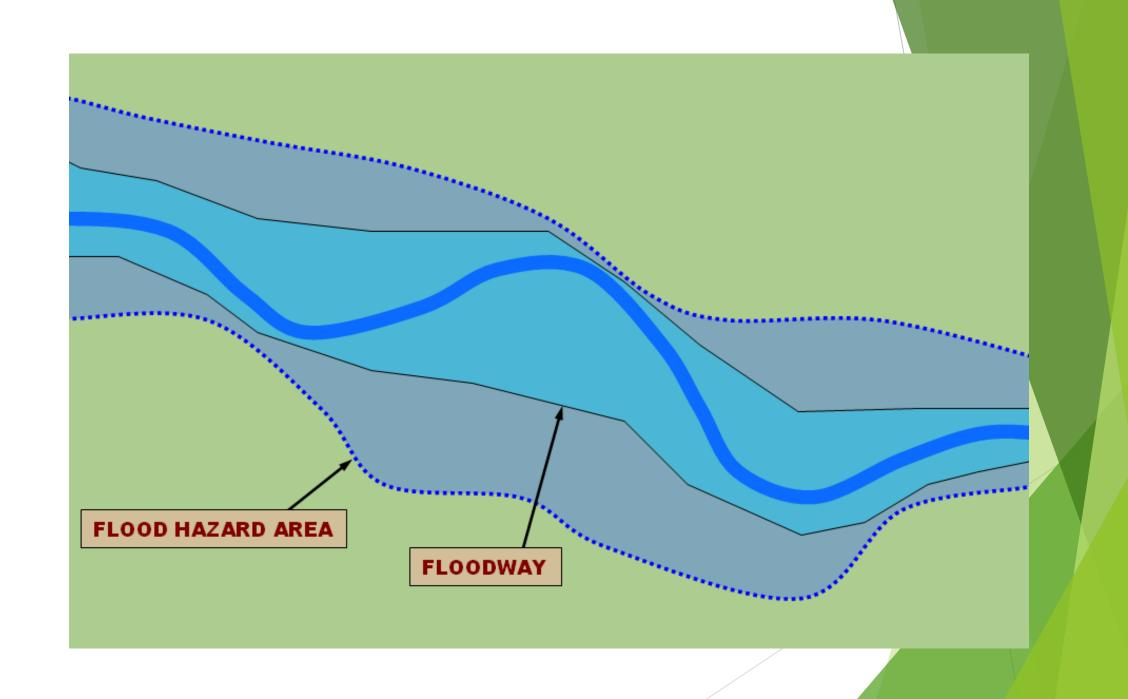


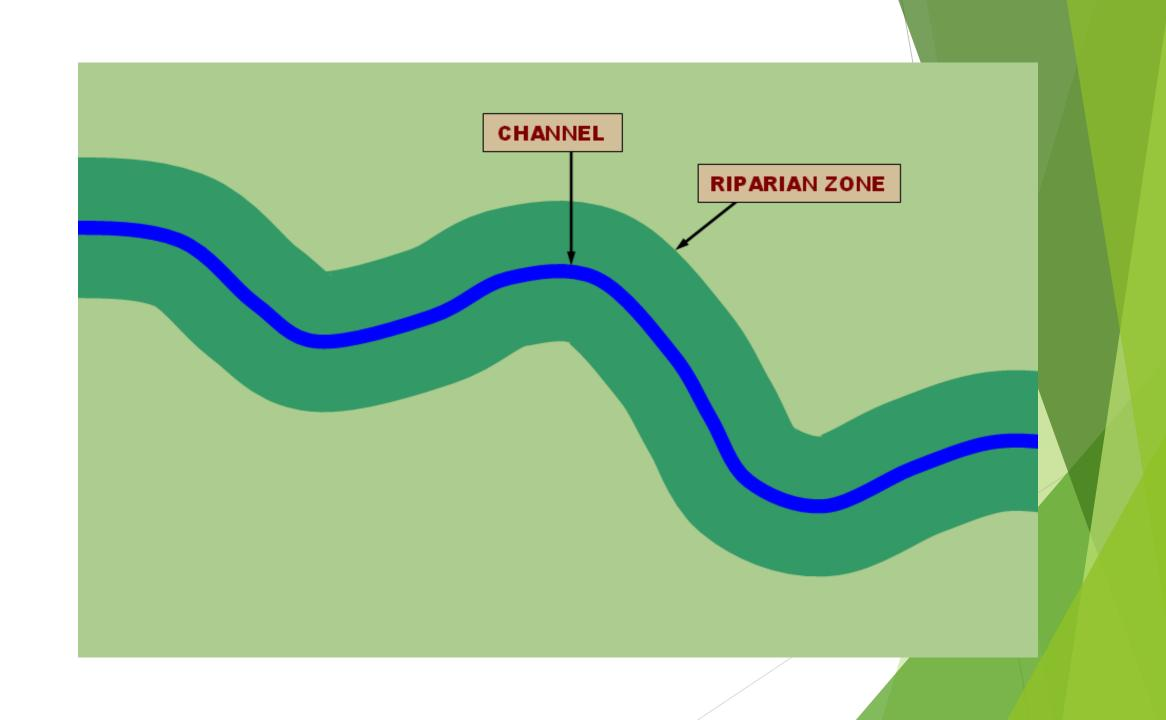


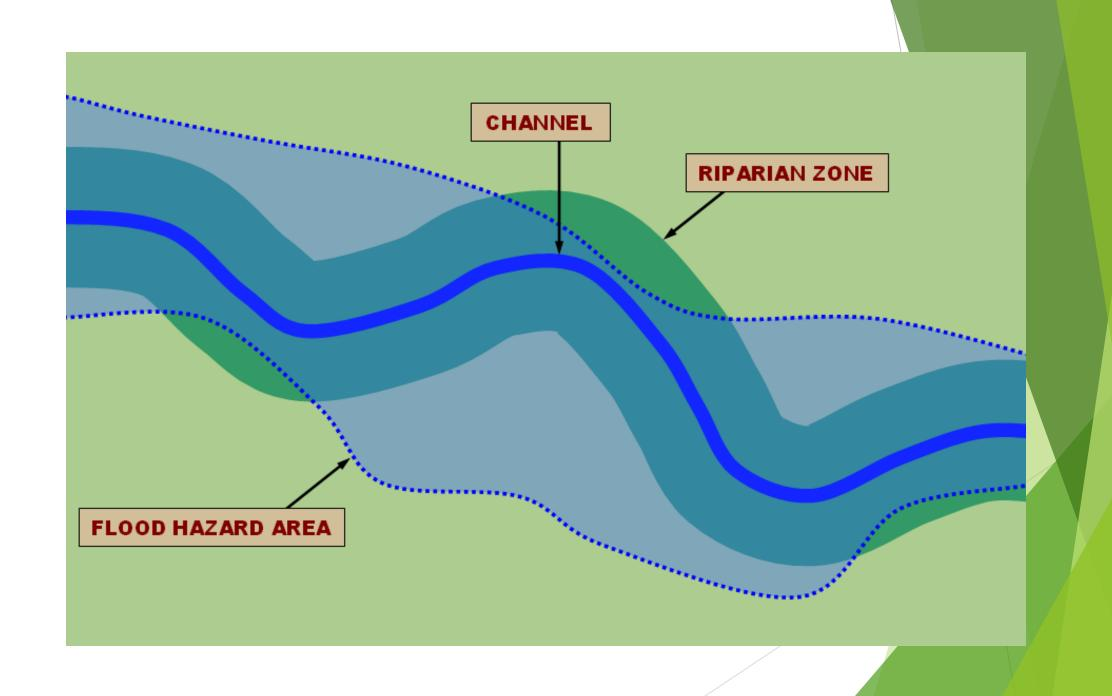
### Flood Hazard Area

► The flood hazard area is comprised of the floodway and flood fringe









## Stormwater Management (SWM)





## Stormwater Management Triggers

- ▶ ¼ acre of new net impervious
  - ► Triggers Quality, Quantity, Recharge
  - Curbing roadway that was umbrella drainage counts as new impervious
- ▶ 1 acre of ground disturbance
  - ► Triggers Quantity and Recharge



# Regulatory Stormwater Management Requirements

- Quality
  - ► 80% Total Suspended Solids (TSS) removal for new impervious surface
  - ▶ 95% TSS removal for discharge to C-1 water
  - ► 50% TSS removal for reconstructed impervious surface
  - This requirement causes most basins to be built

- Recharge
  - Recharge same amount as pre development condition
  - Recharge difference between pre and post development run off quantity
- Quantity
  - Equal to or less than pre development conditions

# Best Management Practices (BMPs) To Address Stormwater Management

- Basins
  - ► Infiltration
  - Retention
  - Detention



Tide-flex Valve

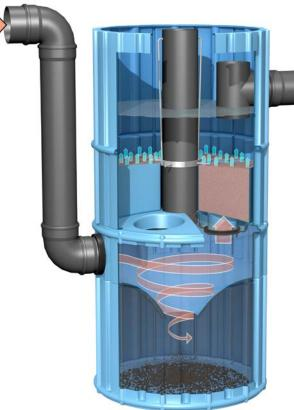
Manufactured
Treatment Devices

► Swirl Chambers

▶ Off line & On line

► Oil & Water Separators





#### When in doubt...

- ► Sandra Blick
- ► David Rauzino
- Ryan Reali
- ► Kevin Bancroft
- ► Bakula Patel
- Vishal Patel
- Meeta Trivedi



# Questions?

# Hazardous Waste Unit

The NJDOT commonly encounters contaminated sites that affect the planning, design, ROW, and construction of the State's transportation infrastructure  Hazardous Waste Unit, supports the Environmental Solution E-Teams, Project Management, Design and Construction associated with the management of contaminated soil and groundwater, asbestos and Underground Storage tanks (known and unknown)









- Support the Design and Construction
- Investigate any properties proposed for ROW acquisition to preserve the State's "innocent purchaser rights"
- Conducts a Hazardous Waste (HW) Screening during CD/PE to identify potential Areas of Concern (AOC).
- AOC may require further evaluation of potential soil and/or groundwater contamination based on proposed construction activities

• NJDEP's Linear Construction Technical Guidance Document, dated January 2012, is technical guidance designed to help the person conducting a linear construction project (i.e., most of NJDOT projects) to ensure that contamination encountered during the project is handled in a manner that is protective of human health, safety and the environment.

# Conducting a Hazardous Waste Study

The intent is to identify the presence or likely presence of hazardous substances and/or contamination within the existing and proposed Right-of-Way plus 250 feet on either side.

#### Areas of Concern

- Properties of questionable environmental integrity
- Solid and Hazardous Waste Landfills
- Industrial Facilities
- Properties with Storage Tanks (underground and above)
- Properties with the potential for Storage Tanks
- Railroads
- Spills
- Farmland (orchards)

#### Resources

Federal Databases – EPA Envirofacts

State Database - NJ-GeoWeb and DEP DataMiner

#### Historic Land Use Review

- Historic Aerial Photographs
  - NJDEP requires investigation back to 1930
  - www.historicaerials.com
- Sanborn Fire Insurance Maps
  - Not available for all areas
- NJDEP Historic Fill Maps
  - www.state.nj.us/dep/njgs/geodata/dgso4-7.htm
  - These maps show areas of historic fill covering more than approximately 5 acres

#### **NJDOT HQ 1979**

#### NJDOT HQ 1940






- Field check to match up database searches
  - Verify Property addresses
  - Industrial or Residential property
  - Land Use
- Looking for areas of potential concern
  - Monitoring wells
  - UST
  - Stained soil (oil or other)
  - Poor housekeeping
  - Building structure
  - Railroad
  - Fill location and/or stockpiled soils
  - Location of potential concern
    - Front of property where construction may occur
    - Several hundred feet from construction area

Monitoring Wells



Drums and Groundwater storage Tank



Above Ground Storage Tanks



UST Field



Former Service Station



#### Asbestos

- <u>Asbestos Surveying</u> provides sampling, certified lab testing, and generates a report identifying the type, location and amount of asbestos present
- <u>Asbestos Abatement</u> provides specification to be added to a construction contract's Special Provisions. It tells a Contractor removing the asbestos exactly what to do and how to do it.
- The Abatement also provides an on-site asbestos specialist working on NJDOT's behalf who oversees the Contractor's asbestos removal operations, performs related air-monitoring, and ensures proper disposal

 Hazardous Waste Unit, supports the Environmental Solution E-Teams, Project Management, Design and Construction associated with the management of contaminated soil and groundwater, asbestos and Underground Storage tanks (known and unknown)

# Questions?

#### **Soil Erosion & Sediment Control Unit**

- Reviews Soil Erosion and Sediment Control Plans and Reports
- Certifies the Soil Erosion and Sediment Control Plans and sends to the Soil Conservation District as DOT is self-certifying
- Processes Requests for Authorization (RFAs) to DEP under the NJPDES program for projects with one acre or more of disturbance
- Represents NJDOT at the monthly meeting of the State Soil Conservation Committee
- Coordinates with Landscape's Construction Support personnel and the Resident Engineer for corrective actions in the field

